Provenance and tectonic settings of the Lower Siwalik Subgroup, Jammu, Northwest Himalaya

SUNDEEP K. PANDITA^{*}, SUNIL K. BHAT, SHAM S. KOTWAL, YUDHBIR SINGH and KULDEEP K. THAKUR

Department of Geology, University of Jammu, Jammu 180 006, India. *Corresponding author: sundeep.pandita@gmail.com

(Received 18 December, 2013; revised version accepted 18 January, 2014)

ABSTRACT

Pandita SK, Bhat SK, Kotwal SS, Singh Y & Thakur KK 2014. Provenance and tectonic settings of the Lower Siwalik Subgroup, Jammu, Northwest Himalaya. The Palaeobotanist 63(1): 17–23.

The sandstones of the two representative stratigraphic sections of the Lower Siwalik Subgroup of Ramnagar area in Jammu region of Northwest Himalaya are studied to infer the provenance and tectonic settings of the source area. The sandstones are fine- to medium-grained and moderately to well sorted. These sandstones consist of three varieties of quartz with small amounts of feldspar, lithic fragments and micas and are classified as sublitharenites, subarkoses and litharenites. These rocks belong to the collision orogenic belt of tectonic regime and have been derived from a mixed provenance that includes plutonic basement, sedimentary and meta-sedimentary rocks.

Key-words-Lower Siwalik Subgroup, Provenance, Tectonic settings, Jammu.

उत्तर–पश्चिम हिमालय में जम्मू के निम्न शिवालिक उपसमूह के मूल स्रोत और विवर्तनिक विन्यास

संदीप के. पंडिता, सुनील के. भट्ट, शाम एस. कोतवाल, युधबीर सिंह एवं कुलदीप के. ठाकुर

सारांश

उत्तर—पश्चिम हिमालय के जम्मू प्रांत में रामनगर क्षेत्र के निम्न शिवालिक उपसमूह के दो निरूपक स्तरिक खंडों के बलुआपत्थरों का स्रोत क्षेत्र के मूल स्रोत एवं विवर्तनिक विन्यासों के अनुमान लगाने हेतु अध्ययन किया गया है। बलुआपत्थर पतले से मध्य दानेदार एवं मध्यम रूप से अच्छे प्रकार के हैं। इन बलुआपत्थरों में फेल्डस्पारों, शिली खंडजों एवं अभ्रकों की कम मात्रा सहित क्वार्टज़ के तीन प्रकार सन्निहित हैं तथा सबलिथेरेनाइटीज, सबआर्कोजिज व लिथेरेनाइटीज के रूप में वर्गीकृत हैं। ये शैल (चट्टानें) विवर्तनिक प्रवृत्ति की संघट्ट पर्वतनी पट्टी की हैं तथा मिश्रित मूल स्रोत से व्युत्पन्न हुई हैं जो वित्तलिक आधार, अवसादी एवं आप्लव—अवसादी चट्टान अंतर्विष्ट हैं।

सूचक शब्द—निम्न शिवालिक उपसमूह, मूल स्रोत, विवर्तनिक विन्यास, जम्मू।

INTRODUCTION

THE origin of Himalaya was due to continental collision between Indian and Eurasian plates that took place during the Late Cretaceous to Early Eocene times (Searle *et al.*, 1987; LeFort, 1989; Searle, 1991; Thakur, 1992). The northward movement of Indian Plate closed the Neo–Tethys Ocean to its north, and subsequently it collided with Eurasian Plate along Indus Suture Zone around 55 Ma (Besse & Courtillot, 1988; Dewey *et al.*, 1989). Northward movement of Indian Plate resulted in continuous uplift of the Himalayan arc and increase in erosion rate. Huge quantities of sediments got accumulated in the Himalayan Foreland Basin (HFB) due to intense uplift and erosion of Himalaya after the collision. This foreland basin is a product of tectonic activities that have been taking place in the orogenic belt in the Cenozoic era and continue till date. The rock sequence in the HFB includes Murree (Dharamsala) Group of Late Eocene (or Oligocene) to Early Miocene age and the overlying Siwalik Group of Middle Miocene to Early Pleistocene age. The Siwalik

© Birbal Sahni Institute of Palaeobotany, India

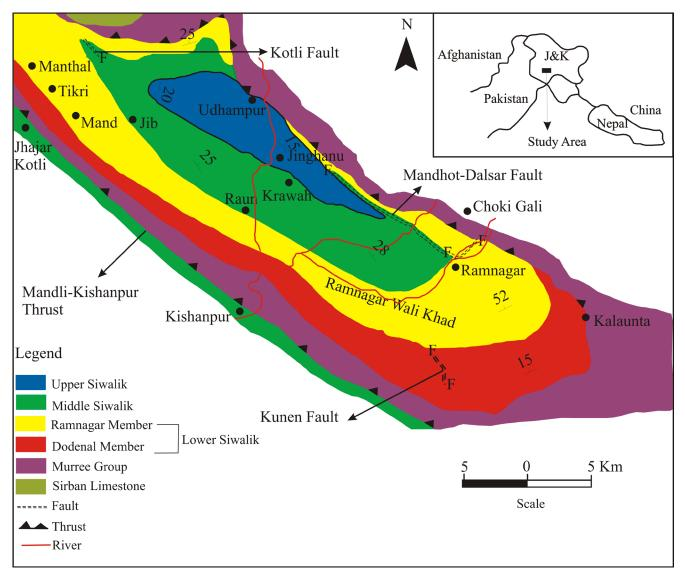


Fig. 1-Location and geological map of the study area (modified after Gupta, 2000).

Group represents a thick succession composed of sandstones, mudstones and conglomerates extending from Potwar Plateau in the west through the well developed stratigraphic sections in Jammu and Kashmir to Arunachal Pradesh in the east.

The Siwalik Group has received significant attention in terms of stratigraphy, structural geology, sedimentology and petrography. However, the data on the petrography of these rocks in Jammu and Kashmir is meagre. The available data on these rocks is only from the Middle and Upper Siwalik subgroups (Wakhloo & Bhatia, 1967; Bhatia, 1970; Pandita, 1991, 1996; Bhat & Pandita, 1991).

The present work is the first account of petrographic characters and mineral composition of Lower Siwalik sandstones of Ramnagar area (Fig. 1). The main objective of this study is to identify the source rock characters and tectonic setting.

GEOLOGICAL SETTING

In Jammu region the Siwalik Group of rocks is exposed on the northern and southern limbs of the thrust cored Suruin–Mastgarh anticline extending from west to east as a connecting link between the Siwalik rocks exposed in Pakistan and beyond Ravi River (India). The Siwalik Group represents Lower–, Middle–, and Upper Siwalik subgroups and is disposed in parallel folded zones. These rocks generally dip in southwest–northeast direction at varying angles between 80° (Lower Siwalik) to 10° (Upper Siwalik).

The Ramnagar area of the Udhampur District in Jammu and Kashmir State exposes a thick pile of the Lower Siwalik rocks classified as Ramnagar Formation by Gupta and Shali (1989) and is famous for its rich vertebrate fossil record. Various workers have described the fauna in this area (e.g.,

<u>Symbol</u>	Definition
Qm	Monocrystalline quartz
Qp	Polycrystalline quartz
С	Chert
Р	Palgioclase feldspar
Κ	Potassium feldspar
Ls	Meta-sedimentary rock fragments
Lv	Volcanic rock fragments
NUM	Non–undulatory monocrystalline quartz grains
UM	Undulatory monocrystalline quartz grains
Recalculat	ted components
Qt	Total quartzose grains (=Qm+Qp+C)
F	Total feldspar grains (=P+K)
L	Total unstable lithic fragments (=Ls+Lv)
Lt	Total lithic grains (=L+Ls+Lv)

Qp Total polycrystalline quartzose grains (=Qp+C)

Table 1-Key for petrographic and other parameters used in this study.

Satsangi, 1964; Dutta et al., 1976; Vasishta et al., 1978; Gaur & Chopra, 1983; Gupta & Shali, 1989, 1990; Nanda & Sehgal, 1993, 2005; Sehgal, 1994, 1998; Gupta, 2000; Parmar & Prasad, 2006; Parmar, 2007). These rocks have been divided into Dodenal (= Kamlial Formation) and Ramnagar (= Chinji Formation) members by Gupta (2000). The Dodenal Member, lower part of the subgroup, has very good exposures along the Kalaunta locality and consists of brown, reddish brown, grey and buff sandstones, reddish brown to dark brown siltstones and light brown to reddish brown mudstones. The upper part of the subgroup, Ramnagar Member, is exposed along the Ramnagar Khad (seasonal stream) and comprises of multistoried sandstone bodies with fine- to medium-grained grey, greenish grey, buff, purple to dull grey sandstones, reddish brown to dark brown siltstones and bright red to reddish brown mudstones. These rocks are sandwiched between the Murree Formation and the Middle Siwalik on both the limbs of the doubly plunging Udhampur Syncline (Fig. 1).

19

METHODOLOGY

Twenty three sandstone samples from the Lower Siwalik Subgroup in Kalaunta and Ramnagar areas were studied for petrographic analysis. The thin sections were examined under a polarizing petrological microscope. The modal compositional fields are shown as triangular QtFL (total quartz–feldspar–lithic fragments) and QmFLt (monocrystalline quartz–feldspar–total lithic fragments) diagrams to differentiate maturity and source rocks. The constituent minerals of the sandstones were classified into mono–crystalline quartz, polycrystalline quartz, feldspar and lithic fragments (volcanics, sedimentary, meta–sediments and cherts). Classification and tabulation of grain types was done following the method of Dickinson (1985). Definitions of raw and recalculated parameters used in the analysis are given in Table 1.

PETROFACIES

Kalaunta Section

The studied sandstones are fine– to medium–grained; moderately to well sorted and the shape of the grains varies from subangular to subrounded. The average framework composition of the sandstone is Qt = 86 %, F = 5 % and L =9 % (Table 2) which is classified as sublitharenite, subarkose and litharenite. The quartz grains are of monocrystalline type and generally show undulatory extinction. Feldspar occur in small amount and are present commonly as plagioclase feldspar and microcline. The rock fragments observed include

Sample													
No. Qt(%)		F	L(%)	Qm(%) NUM		UM	Lt(%) P ₂₋₃		P _{>3}	Qp(%) Lv(%) Ls(%) P(%)			
K-1	88	4	8	80	5	62	16	8	25	8	6	2	4
K-2	80	5	15	70	8	58	25	4	30	10	9	6	5
K-3	81	6	13	68	4	65	26	5	26	13	11	2	6
K–4	88	4	8	70	6	60	26	7	27	18	3	5	4
K-5	87	6	7	75	8	62	19	8	22	12	2	5	6
K-6	88	3	9	75	5	67	22	3	25	13	3	6	3
K-7	88	5	7	77	7	64	18	2	27	11	4	2	5
K-9	89	3	8	75	5	65	22	4	26	14	6	2	3
K-10	84	6	10	65	6	56	29	3	35	19	6	4	6
Avg.	86	5	9	73			22			13	6	4	5

Qt=Total quartz, Qm=Monocrystalline quartz, Qp=Polycrystalline quartz, F=Total feldspar, L=Lithic fragments, NUM=Non-undulatory monocrystalline quartz, UM=Undulatory monocrystalline quartz, Lt=Total lithic fragments, Ls=Meta-sedimentary rock fragments, Lv=Volcanic lithics, P=Palgioclase feldspar, $P_{2,3}=>75\%$ of total polycrystalline quartz, $P_{3,3}=>25\%$ of total polycrystalline quartz.

Table 2-Detrital framework grains (count percentage) of the Lower Siwalik Subgroup of the Kalaunta Section.

polycrystalline quartz grains, lithic fragments and chert. Muscovite flakes are also observed in these sandstones. Lithic fragments range from 16 to 29 % (av. 22 %) and are dominated by polycrystalline lithics including chert followed by volcanic (Lv, av. 6 %) and sedimentary (Ls, av. 4 %) fragments.

Ramnagar Section

The sandstones in the Ramnagar Section range from fineto medium-grained, moderately to well sorted and subangular to subrounded. These sandstones belong to sublitharenite group with the framework consisting predominantly of quartz (av. 86 vol. %), lithic fragment (av. 10 vol. %) and feldspar (av. 4 vol. %) (Table 3). Few samples also belong to subarkoses and litharenites. The framework grains are dominated by monocrystalline quartz, followed by lithic fragments and micas. Both altered and fresh varieties of feldspar occur in the form of plagioclase and microcline. Alteration and leaching of the feldspar grains is observed along the cleavage planes and grain boundaries. Tiny and large muscovite flakes are also observed in these sandstones. The lithic fragments include polycrystalline quartz grains (Qp), chert fragments and meta sedimentary lithics (Ls). Chert grains are rare and are distinguished from polycrystalline quartz by their fine internal grain size. For the purpose of counting, chert fragments were included in the polycrystalline quartz counts. Polycrystalline quartz grains constitute an average of 12 vol. % and metasedimentary lithics constitute 5 vol. %. The quartz grains generally show undulatory extinction. Some of the quartz grains contain inclusions and overgrowths. Polycrystalline quartz grains posses both sharp and sutured intercrystal boundaries.

PROVENANCE

Detrital quartz grains in sedimentary rocks are often used as an indicator of provenance. Basu *et al.* (1975), Young (1976) and Zuffa (1980) have shown usefulness of quartz types like nonundulatory monocrystalline (NUM), undulatory monocrystalline (UM), polycrystalline with 2–3 crystal units per grain (P_{2-3}) and polycrystalline with more than 3 crystal units per grain ($P_{>3}$) in determining the provenance for detrital quartz populations.

In the present study the data obtained on quartz types is shown in Tables 2 and 3 and is plotted on diamond diagrams (after Basu et al., 1975). In both the studied sections the data on quartz types fall in low rank metamorphic source (Fig. 2a, b). Polycrystalline quartz showing two distinctly different sizes of crystals within a single grain is diagnostics of metamorphic quartz (Pettijohn et al., 1972). Metamorphic source lying to the north of the Siwalik belt has been suggested for Chinji Formation in Pakistan (Khan, 1994). The volcanic rock fragments, biotite and muscovite are also seen in some of the thin sections. This study reveals that quartz is the most dominant constituent (86 vol. % on an average) in these sandstones and most of the monocrystalline quartz shows undulose extinction and contains few inclusions and overgrowths. Presence of the non-undulatory quartz grains is indicative of metamorphic and igneous provenance (Blatt et al., 1980). Predominance of unit quartz and undulose extinction counterpart is indicative of plutonic and low rank metamorphic source (Basu et al., 1975). Undulose quartz points to tectonic disturbances in the depositional site (Blatt & Christie, 1963). Polycrystalline quartz with three to four intra-crystalline units and poorly sutured boundaries are

Sample													
No.	Qt(%)	F	L (%)	Qm(%) NUM	UM	Lt(%)	P ₂₋₃	P _{>3}	Qp(%)	Lv(%)	Ls(%)	P(%)
R-1	87	6	7	80	6	65	14	4	25	7	4	3	6
R-2	84	5	11	68	5	60	27	5	30	16	5	6	5
R-4	83	5	12	68	8	69	27	3	20	15	7	5	5
R-5	85	2	13	70	3	60	28	5	32	15	6	7	2
R-6	80	5	15	65	3	66	30	3	28	15	9	6	5
R-7	86	4	10	76	7	62	20	6	25	10	4	6	4
R-8	84	6	10	70	5	58	24	4	33	14	6	4	6
R-9	87	5	8	79	4	60	16	10	26	8	5	3	5
R-10	89	6	5	82	7	68	12	5	20	7	2	3	6
R-12	84	5	11	70	4	66	25	2	28	14	5	6	5
R-13	92	2	6	82	5	56	16	7	32	10	0	6	2
R-14	84	4	12	72	6	70	24	2	22	12	7	5	4
R-15	90	4	6	80	6	62	16	5	27	10	1	5	4
R-16	86	4	10	75	7	65	21	3	25	11	4	6	4
Avg.	86	4	10	74			21			12	5	5	5

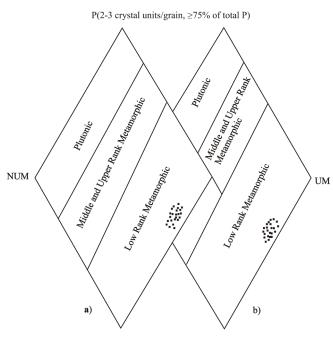
Table 3—Detrital framework grains (count percentage) of the Lower Siwalik Subgroup of the Ramnagar Section.

suggestive of a low rank metamorphic source (Blatt & Christie, 1963; Blatt, 1967). This study reveals that sediments of the investigated area may have been derived from variety of source rocks. This interpretation is also supported by the presence of opaque mineral grains, which reflect derivation from metamorphic and igneous rocks (Bhat, 2008).

TECTONIC SETTINGS

To understand the tectonic setting, the petrofacies were plotted in standard triangular diagrams Qt–F–L and Qm–F–Lt after Dickinson (1985). The Qt–F–L diagram emphasizing factors controlled by provenance, relief, weathering and transport mechanism is based on total quartzose, feldspar and lithic modes. In this diagram, the samples of both the studied sections lie in the recycled orogen provenance (Fig. 3a, b) with a source primarily in the quartzose recycled orogen provenance field. Global sandstone petrographic classification show that petrofacies that plot within the recycled orogen provenance field are commonly derived from meta–sedimentary and sedimentary rocks that were originally deposited along former passive continental margins (Dickinson & Suczek, 1979; Dickinson, 1985).

The Qm–F–Lt diagram (Fig. 4a, b) shows that the data plot of both the studied lithosections fall in the quartzose recycled provenances field. The sandstone petrofacies indicate multiple rock sources for these sandstones, which are not reflected in the triangular plots. The apparent reason for this



P(> crystal units/grain, 25% of total P)

Fig. 2—Diamond diagram showing provenance of different quartz types of (a) Ramnagar and (b) Kalaunta sections (after Basu *et al.*, 1975).

could be diagenetic alteration and weathering of unstable framework grains, and consequent increase in the proportion of quartz grains relative to the original detrital composition (Bhat, 2008).

DISCUSSION AND CONCLUSIONS

The dominant framework constituents of the sandstones of the study area are composed of abundant quartz with small amount of feldspar, lithic fragments, micas and accessory minerals. Mineralogically, the sandstones of the studied lithosections are sublitharenites. However, a few are subarkose and litharenite. The abundance of subangular to subrounded, fine monocrystalline quartz grains reflects a moderate abrasion history and relatively longer transport. The low concentration of feldspar and comparatively significant proportion of rock fragments characterise a heterogenous source terrain and longer transport history. The occurrence of different sizes of crystals with sutured intercrystal boundaries within polycrystalline quartz grains points to their metamorphic origin. The diamond diagram shows that these sandstones are derived from low-grade metamorphic source rocks. The relatively greater abundance of monocrystalline quartz indicates that the presence of granitic and volcanic rocks in the source areas, or else the quartz grains have travelled a longer distance of transportation. Pandita and Bhat (1995) and Pandita (1996) have come to the conclusion that the Middle and Upper Siwalik rocks of the southern limb of the Suruin-Mastgarh anticline have been derived from the low to middle and upper rank metamorphic sources in the Himalayan terrain. The progressive increase of the grade from low to high rank in Lower through Middle and Upper Siwalik rocks can be related to the unroofing of the metamorphic terrain in the orogenic Himalaya.

The ternary diagrams (Qt-F-L and Qm-F-Lt) study reveals that sediments of the lithosections were derived from

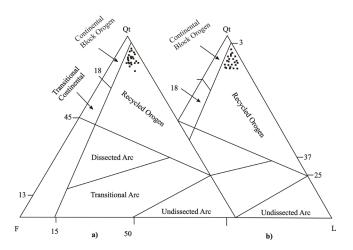


Fig. 3-Qt-F-L diagram of (a) Ramnagar and (b) Kalaunta sections.

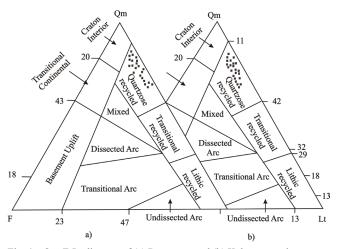


Fig. 4-Qm-F-Lt diagram of (a) Ramnagar and (b) Kalaunta sections.

collision orogenic belt (recycled orogen) provenance. Mostly the sedimentary, partly metamorphic and subordinately volcanic rocks of the orogenic belt constitute the recycled orogen (Dickinson et al., 1983). The sources of the recycled orogenic provenance are deformed and uplifted stratal sequences in subduction zones along collision orogen or within foreland fold-thrust belts. These types of recycled orogenic sandstones (rich in quartz and other lithic fragments) are often deposited in closing ocean basins, diverse successor basins and foreland basins (Dickinson & Suczek, 1979). Sands derived from fold-thrust systems of indurated sedimentary and low-grade metamorphic rocks have consistently low contents of feldspar and volcanic rock fragments (Dickinson & Suczek, 1979). Pandita (1996) has come to the conclusion that the Middle and Upper Siwalik subgroups in Jammu have been derived from collision orogenic belts. These results are consistent with observations (collision orogen) made in Kohat-Potwar area by Abassi and Friend (1989), in Surai Khola and Bakiya Khola sections in Nepal (recycled orogen provenance) by Critelli and Ingersol (1994), and in modern Indus River (Kohistan island arc terrain) by Johnson et al. (1985).

Acknowledgements—The authors are thankful to Prof. G.M. Bhat for his valuable suggestions from time to time. The manuscript has improved due to comments of two anonymous reviewers. The facilities developed by the Department of Geology under DST–FIST and UGC–SAP schemes were used during this work.

REFERENCES

- Abbasi IA & Friend PF 1989. Uplift and evolution of the Himalayan orogenic belt, as recorded in the foredeep sediments. Zeitschrift fur Geomorphologie 76: 75–88.
- Basu A, Young SW, Suttner LJ, James WC & Mack GH 1975. Re–evaluation of the use of undulatory extinction and polycrystallinity in detrital quartz for provenance interpretation. Journal of Sedimentary Petrology 45:

873-882.

- Besse J & Courtillot V 1988. Palaeogeographic maps of the continents bordering the Indian Ocean since the Early Jurassic. Journal of Geophysical Research 93: 1791–1808.
- Bhat GM & Pandita SK 1991. Provenance, tectonic setting and depositional environment of Middle Siwalik sandstones of Jammu region. Abstract. Siwalik–91 Symposium: 11.
- Bhat SK 2008. Fluvial Architecture of Lower Siwalik Subgroup of Ramnagar area, Udhampur, North West Himalaya. Unpublished Ph.D. Thesis, University of Jammu, Jammu: 1–100.
- Bhatia TR 1970. Petrology of the Siwalik Formations of Jammu Hills, Unpublished Ph.D. Thesis, University of Jammu, Jammu: 1–272.
- Blatt H 1967. Provenance determinations and recycling of sediments. Journal of Sedimentary Petrology 37: 1031–1044.
- Blatt W & Christie JM 1963. Undulatory extinction in quartz of igneous and metamorphic rocks and its significance in provenance studies of sedimentary rocks. Journal of Sedimentary Petrology 33: 559–579.
- Blatt H, Middleton GV & Murray RC 1980. Origin of Sedimentary Rocks. Prentice Hall Inac.: 1–634.
- Critelli S & Ingersol RV 1994. Sandstone Petrology and provenance of the Siwalik Group (northwestern Pakistan and western–southeastern Nepal). Journal of Sedimentary Research 64: 815–823.
- Dewey JF, Cande S & Pitman WC 1989. Tectonic evolution of the India/ Eurasia collision zone. Journal Eclogate Geologicae Helvetiae 82: 717–734.
- Dickinson WR 1985. Interpreting provenance relation from detrital modes of sandstones. *In*: Zuffa GG (Editor)—Provenance of Arenites Reidel, Dordrecht: 333–363.
- Dickinson WR & Suczek CA 1979. Plate tectonics and sandstone compositions. Bulletin of the American Association of Petroleum Geologists 63: 2164–2181.
- Dickinson WR, Beard LS, Brakenridge GR, Erjavec JL, Ferguson RC, Inman KF, Knepp RA, Lindberg FA & Ryberg PT 1983. Provenance of North American Phanerozoic sandstones in relation to tectonic setting. Journal of Geological Society of America Bulletin 94: 222–235.
- Dutta AK, Basu PK & Sastry MVA 1976. On the new finds of Hominids and additional finds of pongids from Siwalik of Ramnagar area, Udhampur District, J&K, State. Indian Journal of Earth Science 3: 234–235.
- Gaur R & Chopra SRK 1983. Palaeoecology of the Middle Miocene Siwalik sediment of a part of Jammu and Kashmir State (India). Palaeogeography Palaeoeclimate Palaeoecology 43: 313–327.
- Gupta SS & Shali AK 1989. Lithostratigraphic classification and structure of the Siwalik succession of Tikri–Udhampur–Ramnagar Sector, Jammu Province, Jammu and Kashmir State. Records of the Geological Survey of India 122: 28, 28A, 28B.
- Gupta SS & Shali AK 1990. Stratigraphy and vertebrate fauna of the Lower Siwaliks of Tikri–Udhampur–Ramnagar Sector and Bilaur area of Udhampur and Kathua districts, J & K State. Records of the Geological Survey of India 123: 30–32.
- Gupta SS 2000. Lithostratigraphy and structure of the Siwalik succession and its relationship with the Murree succession around Ramnagar area, Udhampur District, J & K. Himalayan Geology 21: 53–61.
- Johnson NM, Stix J, Tauxe L, Cerveny PL & Tahirkheli RAK 1985. Palaeomagnetic Chronology, fluvial processes and tectonic implications of the Siwalik deposits near Chinji Village, Pakistan. Journal of Geology 93: 27–40.
- Khan IA 1994. Alluvial architecture and sandstone petrology of the stratotype Chinji Formation, Siwalik Group, northern Pakistan. Himalayn Geology 15: 123–141.
- LeFort P 1989. Himalayan Orogenic Segment. In: Tectonic Evaluation of Tethyan Region (Sengor AMC Ed.) K. Lu, Netherlands: 289–386.
- Nanda AC & Sehgal RK 1993. Siwalik mammalian faunas from Ramnagar (J&K) and Nurpur (H.P.) and lower limit of Hipparion. Journal of Geological Society of India 42: 115–134.
- Nanda AC & Sehgal RK 2005. Recent advances in Palaeontological and Magnetostratigraphic aspects of the Siwalik Group of Northwestern Himalaya. Himalayan Geology 26: 93–102.

- Pandita SK 1991. Size frequency distribution and provenance of Middle Siwalik Sandstones, Jammu Himalaya. Unpublished M.Phil. Dissertation, University of Jammu, Jammu: 1–46.
- Pandita SK 1996. Stratigraphy and facies evaluation of Middle and Upper Siwalik sequence in Jammu Himalaya. Unpublished Ph.D. Thesis, University of Jammu, Jammu: 1–94.
- Pandita SK & Bhat GM 1995. Petrographic and facies evaluation of Middle Siwalik Subgroup Jammu, Himalaya. Journal of Geological Society of India 46: 369–374.
- Parmar V 2007. Palaeontostratigraphy of the Lower Siwalik Subgroup of Jammu Province, Jammu and Kashmir. Unpublished Ph.D. Thesis, University of Jammu, Jammu: 1–306.
- Parmar V & Prasad GVR 2006. Middle Miocene rhizomyid rodent (Mammalia) from the Lower Siwalik Subgroup of Ramnagar, Udhampur District, Jammu and Kashmir, India. Journal N. Jb. Geol. Palaont. Mh. 6: 371–384.
- Pettijohn FJ, Potter PE & Siever R 1972. Sand and Sandstone. Springer Verlag. Berlin. Heidelberg, New York: 1–618.
- Satsangi PP 1964. A preliminary note on the Siwalik vertebrate of Jammu, Udhampur and Ramnagar areas of J&K State. Indian Minerals 18: 1–91.
- Searle MP, Windley BP, Coward MP, Cooper DJW, Rex AJ, Red D, Li Tinch-Dong iao-xa-chang, Jan MQ, Thakur VO & Kumar S 1987. The closing

- of Tethys and tectonics of Himalaya. Journal of Geological Society of America Bulletin 98: 678–701.
- Searle MP 1991. Geology and Tectonics of the Karakoram Mountains. John, Willy and Sons, Chichester, England: 1–358.
- Sehgal RK 1994. Stratigraphic and palaeontologic studies of the Lower Siwalik Subgroup in the Outer Himalaya of Kangra (H.P) and Udhampur Districts (J & K), India. Unpublished Thesis, H.N.B. Garhwal University, Srinagar: 1–311.
- Sehgal RK 1998. Lower Siwalik carnivores from the Ramnagar (J & K), India. Himalayan Geology 19: 109–118.
- Thakur VC 1992. Geology of the Western Himalaya. Pergamon Press, Oxford: 1–363.
- Vasishta RN, Gaur R & Chopra SRK 1978. Geology, fauna and palaeoenvironments of Lower Siwalik deposits around Ramnagar, India. Nature 275: 736–737.
- Wakhloo SN & Bhatia TR 1967. Indo-Brahma or the Siwalik river. Publication Centre for Advance Study in Geology 4: 1–7.
- Young SW 1976. Petrographic textures of detrital polycrystalline quartz as an aid to interpreting crystalline source rocks. Journal of Sedimentary Petrology 46: 595–603.
- Zuffa GC 1980. Hybrid arenites: their composition and classification. Journal of Sedimentary Petrology 50: 21–29.